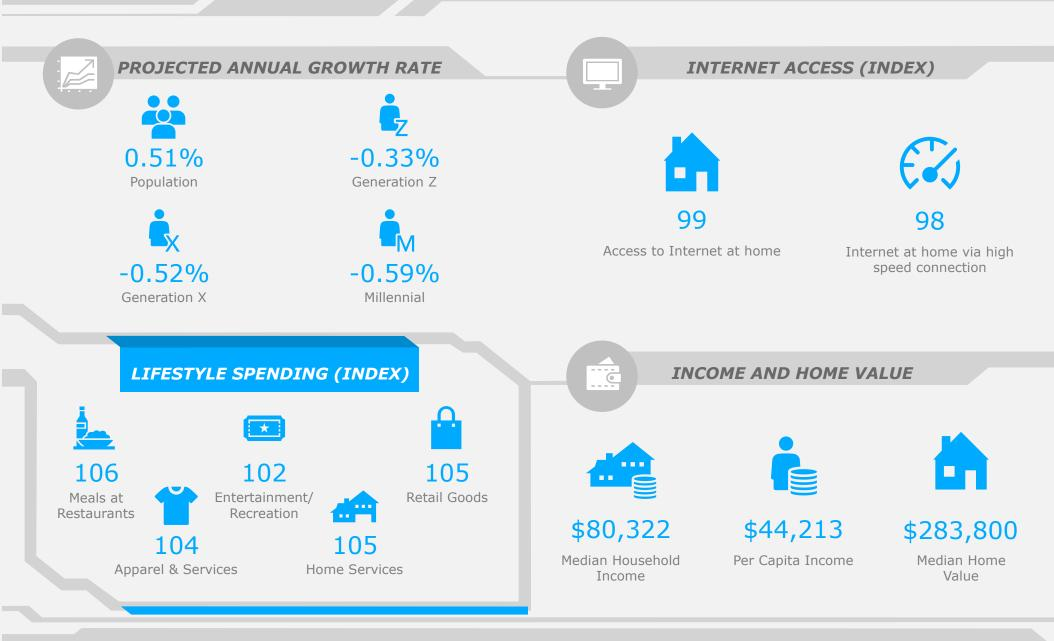
OFFICE MARKET PROFILE

3201 N Pecos St, Midland, Texas, 79705 Ring: 1 mile radius This infographic provides a set of key demographic, market potential and spending indicators that allow you to quickly understand the market opportunities and demographics of an area that provide powerful decision-making insight about office location.



Learn more about this data



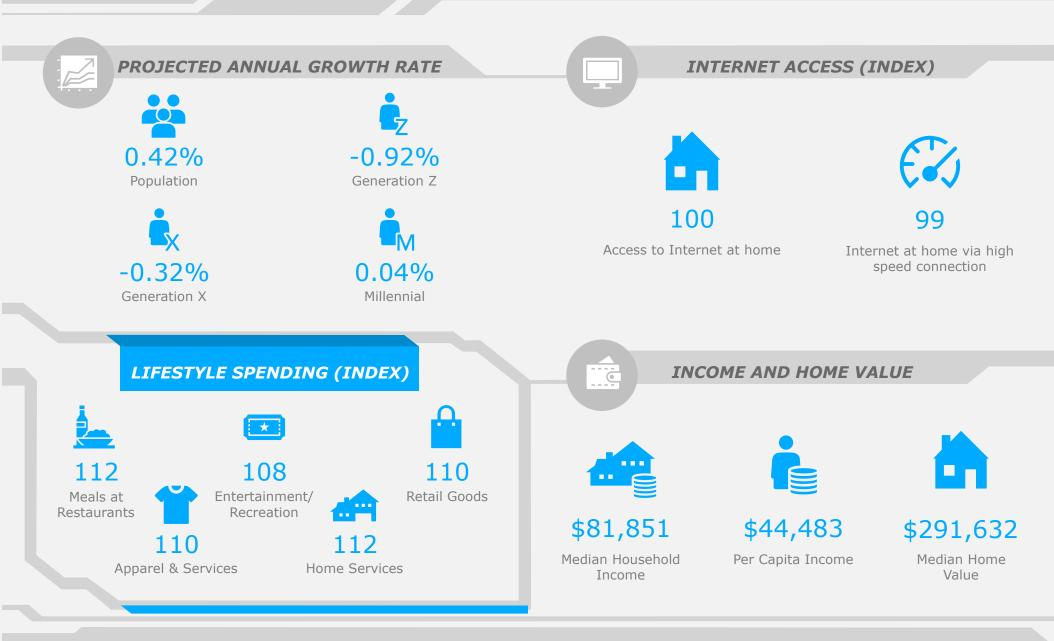
Source: This infographic contains data provided by Esri (2023, 2028), Esri-MRI-Simmons (2023), Esri-U.S. BLS (2023). © 2024 Esri

OFFICE MARKET PROFILE

3201 N Pecos St, Midland, Texas, 79705 Ring: 2 mile radius This infographic provides a set of key demographic, market potential and spending indicators that allow you to quickly understand the market opportunities and demographics of an area that provide powerful decision-making insight about office location.



Learn more about this data



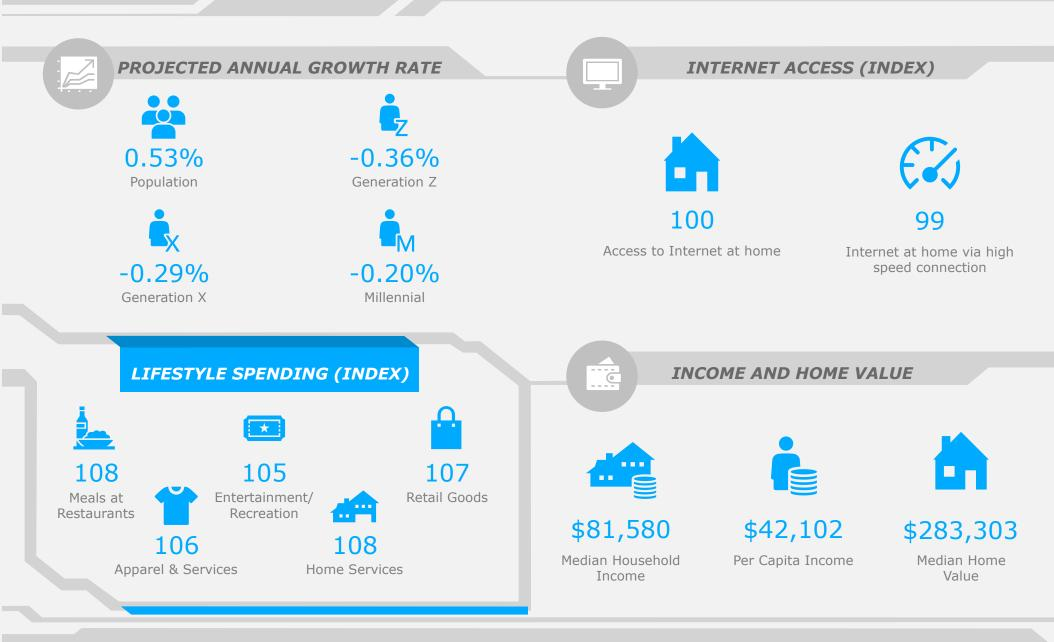
Source: This infographic contains data provided by Esri (2023, 2028), Esri-MRI-Simmons (2023), Esri-U.S. BLS (2023). © 2024 Esri

OFFICE MARKET PROFILE

3201 N Pecos St, Midland, Texas, 79705 Ring: 3 mile radius This infographic provides a set of key demographic, market potential and spending indicators that allow you to quickly understand the market opportunities and demographics of an area that provide powerful decision-making insight about office location.



Learn more about this data



Source: This infographic contains data provided by Esri (2023, 2028), Esri-MRI-Simmons (2023), Esri-U.S. BLS (2023). © 2024 Esri